


GEOGRAPHY

Paper 1

INSERT

0460/13 October/November 2014

1 hour 45 minutes



READ THESE INSTRUCTIONS FIRST

This Insert contains Fig. 2 for Question 1, Photographs A and B for Question 2, and Photographs C, D, E and F for Question 3.

The Insert is **not** required by the Examiner.

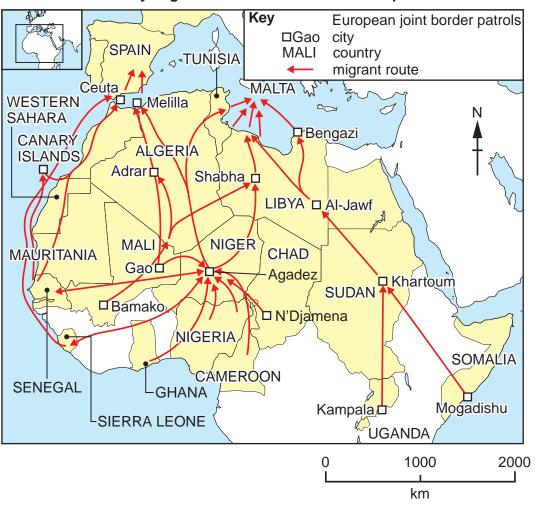
The syllabus is approved for use in England, Wales and Northern Ireland as a Cambridge Interna ional Level 1/Level 2 Certificate.

This document consists of 8 printed pages.



PMT


Fig. 2 for Question 1




Key migrant routes from Africa to Europe





[Turn over




0460/13/INSERT/O/N/14







[Turn over



Copyright Acknowledgements:

Question 1 Figs 1 & 2 Question 2 Photographs A & B

- Question 3 Photographs C, D, E & F
- Question 3 Fig. 4
- Question 4 Fig. 5 Question 4 Fig. 6 Question 5 Fig. 7

- Question 5 Fig. 8
- © http://news.bbc.co.uk/1/hi/world/europe/6228236.stm S. Sibley © UCLES.
- S. Sibley © UCLES.
- Science & Collect.
 Ann Bowen & John Pallister; Revise for Geography GCSE: Syllabus A; Heinemann; 1999; 043510117X.
 K. Brooks; Physical Geography: Process and System; Hodder Arnold H&S; 1985; 034035951X.
 http://www.mongabay.com/borneo.html
 WHO and UNICEF 2000.

- © GRID-Arendal; http://www.grida.no/publications/vg/africa/page/3115.aspx

Permission to reproduce items where third-party owned material protected by copyright is included has been sought and cleared where possible. Every reasonable effort has been made by the publisher (UCLES) to trace copyright holders, but if any items requiring clearance have unwittingly been included, the publisher will be pleased to make amends at the earliest possible opportunity.

Cambridge International Examinations is part of the Cambridge Assessment Group. Cambridge Assessment is the brand name of University of Cambridge Local Examinations Syndicate (UCLES), which is itself a department of the University of Cambridge.